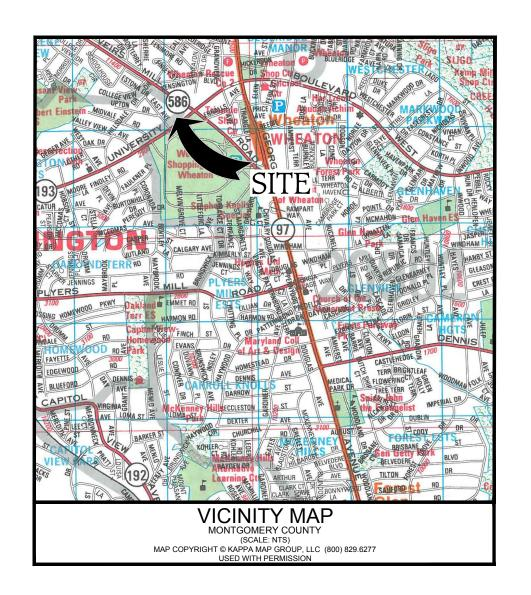



GENERAL NOTES Area: 224,712 sqft or 5.16 Acres Zone: CR-3.0, C-2.5, R-2.5, H-100 CR-5.0, C-4.5, R-4.5, H-130 CRN-1.5, C-0.25, R-1.5, H-45 R-60

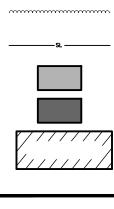
- 1. This site is located on Tax Map HQ51, HQ61 and WSSC grid 214NW03, and identified as Parcels P282, AND 0000 with Tax ID numbers 00966988, 01188512, 01027106, 01027378, 01026977, 01027015, 01027026, 01027004, and01027458. Street addresses are 11250 Views Mill Road, 11200 Views Mill Road, 11227 East Avenue, 11225 East Avenue, 11223 East Avenue, East Avenue, East Avenue, 11217 East Avenue, and Upton Drive respectively.
- 2. Fieldwork for Boundary information, and Topography information 2' contours, was conducted on 02/13/2019 by Charles P. Johnson & Associates. 3. Soils information was obtained from <u>www.websoilsurvey.ncrs.usda.gov</u> on January 23, 2020.
- 4. The site is located within the Lower Rock Creek watershed. 5. The site contains no Special Protection (SPA) or Primary Management (PMA) areas.
- 6. No Historic sites are located within or adjacent to this property. 7. No Rare or Threatened Species, Critical Habitats were observed on this property.
- 8. There are steep slopes located on-site. 9. The site contains no forest. There is a small portion of canopy from the properties along East Avenue
- 10. There are no significant views or vistas located on this site.
- 11. This site is located on tax map HQ51 AND HQ61. 12. This site is located on WSC 200 sheet 214NW03.
- 13. This site is located on ADC map grid F-11A. 14. This site is located in Election District 13.
- 15. This site is located in the Lower Rock Creek watershed. 16. WSSC service categories: S-1, W-1.

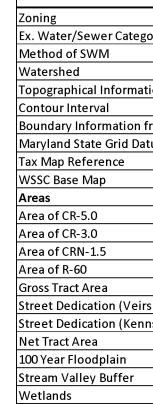
17. Site is to be	serviced by pul	olic water and sev	ver systems.
18. Legal descrip	otions		
Parcel No.	Tax ID	Liber/Folio	Address
282	00966988	57142/231	11250 Views Mill Road
0000	01188512	10990/509	11200 Views Mill Road
0000	01027106	57142/231	11227 East Avenue
0000	01027378	57142/231	11225 East Avenue
0000	01026977	57142/231	11223 East Avenue
0000	01027015	57142/231	East Avenue
0000	01027026	57142/231	East Avenue
0000	01027004	57142/231	11217 East Avenue
0000	01027458	57142/231	Upton Drive






Ο







GRAPHIC SCALE

15

SCALE: 1'' = 30'

LEGEND

	EX SIGNAL POLE
	EX MANHOLE
	EX STORM DRAIN MANHOLE
	EX UTILITY POLE
	EX GUY WIRE
	EX LIGHT
	EX SIGN
	EX FIRE HYDRANT
-	EX PROPERTY LINE
_	EX EASEMENT LINE
_	EX BARBED WIRE
_	EX OVER HEAD WIRE
L	EX TREE LINE
^	EX BUSH HEDGE
-	EX SOIL LINE
	STEEP SLOPES (>15%)
	STEEP SLOPES (>25%)
	EXISTING BUILDING

DATA TA	BLE
	CR-5.0, CR-3.0, CRN 1.5, R-60
ories	W-1/S-1
	Environmental Site Design
	Lower Rock Creek
ion from	Charles P. Johnson & Associates
	2 Foot
rom	Charles P. Johnson & Associates
tum Used	NAD 83/91
	HQ51 and HQ61
	214NW03
	60,885 SF (1.40 Acres)
	98,407 SF (2.26 Acres)
	55,820 SF (1.28 Acres)
	9,605 SF (0.22 Acres)
	224,717 SF (5.16 Acres)
s Mill & University)	11,578 SF (0.27 Acres)
nsington Blvd)	5,504 SF (0.13 Acres)
	207,635 SF (4.77 Acres)
	None
	None
	None

PA	RKING DA	ТА ТАВ	LE (59.6.2.4)			
		Requi	red sp (sp/ga	a)	Exi	sting
& Rental (2	29989 SF)	120s p	(4sp/1000sf)		99 :	sp
59 SF)		20sp (5sp/1000sf)		33 :	sp
		20sp (1.5sp/1000sf)	43 s	sp
		160 s p)		175	total sp
	SOII	S CHA	ART			
	HYDRI	С	SLOPE	SOIL GRO	UP	COMMENTS
silt loam	N	D	8-15%	В		Well drained
land	N	D	N/A	D		N/A

EXISTING CON	NDITIONS PL	AN	
WHEATON 4th DI MONTGOMER	STRICT		
Charles P. Jol Civil and Environmental Eng 1751 Elton Rd., Ste. 300 Silver www.cpja.com • Silver Spring, MD • Gaithersburg, MD • An	ineers • Planners • Lan er Spring, MD 20903 301	dscape Architect	ts • Surveyors 301-434-9394
Civil and Environmental Eng Associates 1751 Elton Rd., Ste. 300 Silve	ineers • Planners • Lan er Spring, MD 20903 301	dscape Architect -434-7000 Fax: D • Frederick, MI TAX MAP:	ts • Surveyors 301-434-9394